Nat. Hazards Earth Syst. Sci. Discuss., 2, C1240–C1248, 2014 www.nat-hazards-earth-syst-sci-discuss.net/2/C1240/2014/ © Author(s) 2014. This work is distributed under the Creative Commons Attribute 3.0 License.



## Interactive comment on "Revision of the geological context of the Port-au-Prince, Haiti, metropolitan area: implications for seismic microzonation" by M. Terrier et al.

## M. Terrier et al.

m.terrier@brgm.fr

Received and published: 30 June 2014

We thank Claudia Flores for her recommendations.

We have changed fig 2 and fig.7 for 2 color maps, and modified fig.6.

In the text, we have added some details as she has recommended and we have reviewed the English translation.

In the joined file, you could find the last version of the text.

We reiterate our thanks to the 2 referees.

C1240

Cordially, Monique Terrier

Please also note the supplement to this comment: http://www.nat-hazards-earth-syst-sci-discuss.net/2/C1240/2014/nhessd-2-C1240-2014-supplement.pdf

Interactive comment on Nat. Hazards Earth Syst. Sci. Discuss., 2, 1613, 2014.

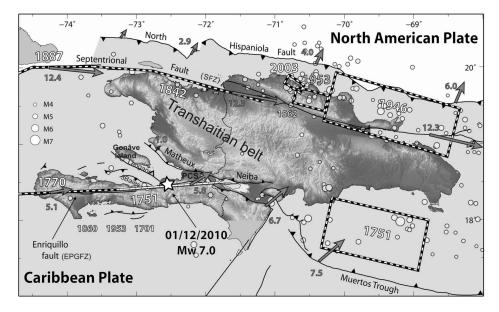


Fig. 1.

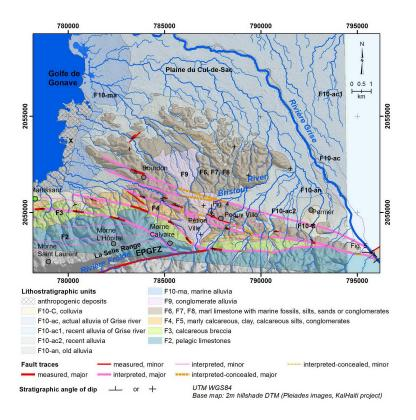


Fig. 2.

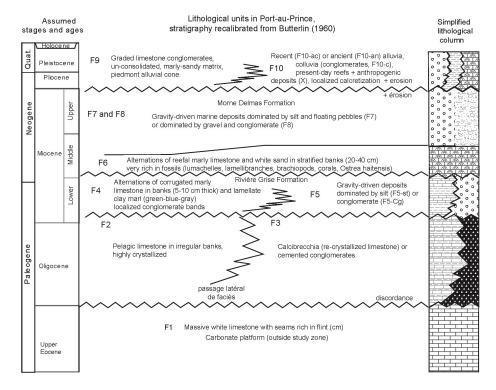


Fig. 3.




Fig. 4.

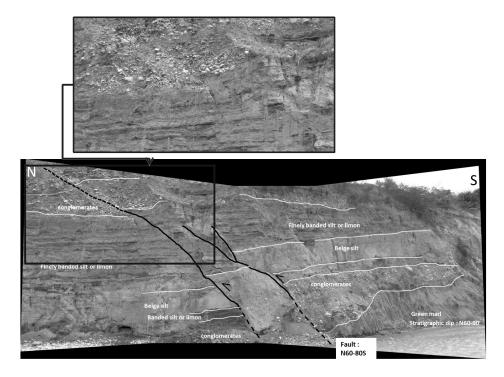


Fig. 5.

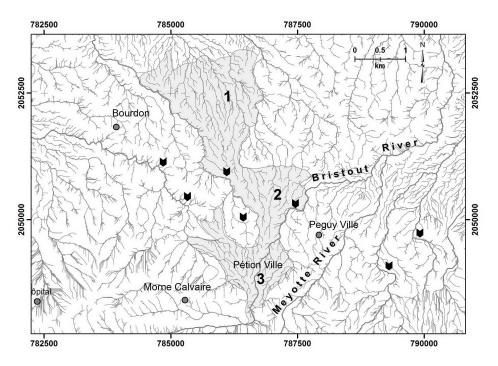


Fig. 6.

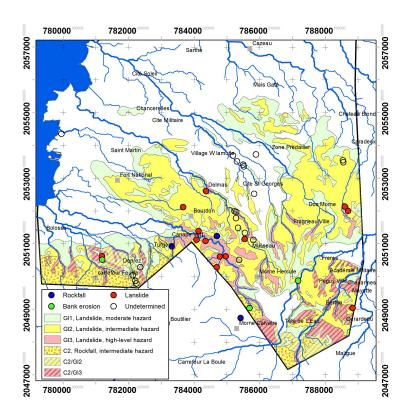


Fig. 7.